
7. AERIAL PHOTOGRAPH OF THE DEVELOPMENT 發展項目的鳥瞰照片



This blank area falls outside the coverage of the relevant aerial photograph 鳥瞰照片並不覆蓋本空白範圍

The Data/Map/Aerial Photograph is/are provided by the CSDI Portal and intellectual property rights are owned by the Government of the HKSAR.

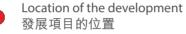
資料/地圖/鳥瞰照片由空間數據共享平台提供,香港特別行政區政府為知識產權擁有人。

Survey and Mapping Office, Lands Department, The Government of HKSAR © Copyright reserved – reproduction by permission only.

香港特別行政區政府地政總署測繪處版權所有,未經許可,不得複製。

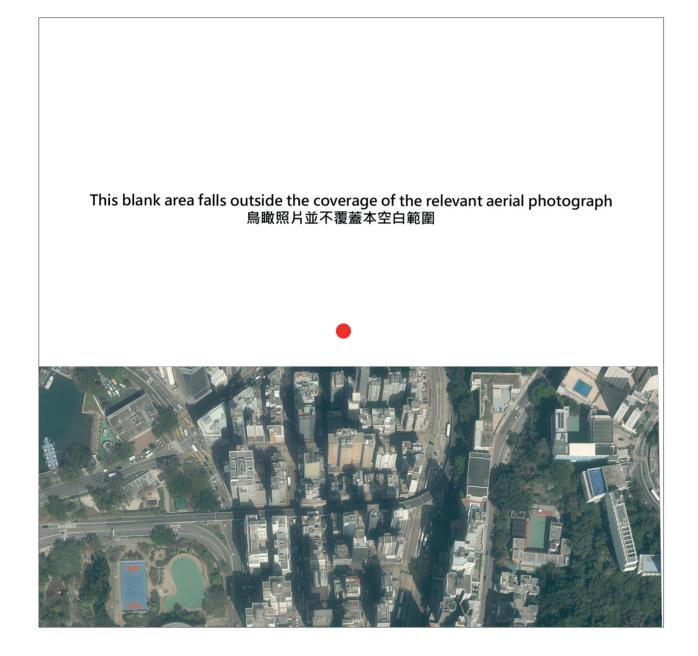
Adopted from part of the aerial photograph taken by the Survey and Mapping Office of the Lands Department at a flying height of 6,900 feet, Photo No. E196654C, dated with 2nd March 2023.

摘錄自地政總署測繪處於2023年3月2日在6,900呎飛行高度拍攝之鳥瞰照片,編號為E196654C。



Note: Due to technical reasons, this aerial photograph has shown more than the area required under the Residential Properties (First-hand Sales) Ordinance.

備註:因技術性問題,此鳥瞰照片所顯示的範圍超過《一手住宅物業銷售條例》的規定。



The Data/Map/Aerial Photograph is/are provided by the CSDI Portal and intellectual property rights are owned by the Government of the HKSAR.

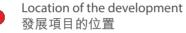
資料/地圖/鳥瞰照片由空間數據共享平台提供,香港特別行政區政府為知識產權擁有人。

Survey and Mapping Office, Lands Department, The Government of HKSAR © Copyright reserved – reproduction by permission only.

香港特別行政區政府地政總署測繪處版權所有,未經許可,不得複製。

Adopted from part of the aerial photograph taken by the Survey and Mapping Office of the Lands Department at a flying height of 6,900 feet, Photo No. E198660C, dated with 6th March 2023.

摘錄自地政總署測繪處於2023年3月6日在6,900呎飛行高度拍攝之鳥瞰照片,編號為E198660C。



Note: Due to technical reasons, this aerial photograph has shown more than the area required under the Residential Properties (First-hand Sales) Ordinance.

備註:因技術性問題,此鳥瞰照片所顯示的範圍超過《一手住宅物業銷售條例》的規定。